Personal presentation



IPROMO

Managing mountain resources and diversities:
the role of protected areas
Ormea 8-18 July 2016

Neha Bisht neha.bisht@icimod.org

International Centre for Integrated Mountain Development

Education

- M.Sc. Natural Resources Management, TERI University, India (2008-2010)
- B.Sc. Forestry, Pantnagar University, India


Employment and main activities

- ICIMOD (2011-present)
- Winrock International India (Climate Change Adaptation)
- Internships: IUCN, India and Central Himalayan Environment Association, India on monitoring forest and agricultural biodiversity



My interests and hobbies

Organic farming, travelling, hiking, photography, singing, writing poems and reading

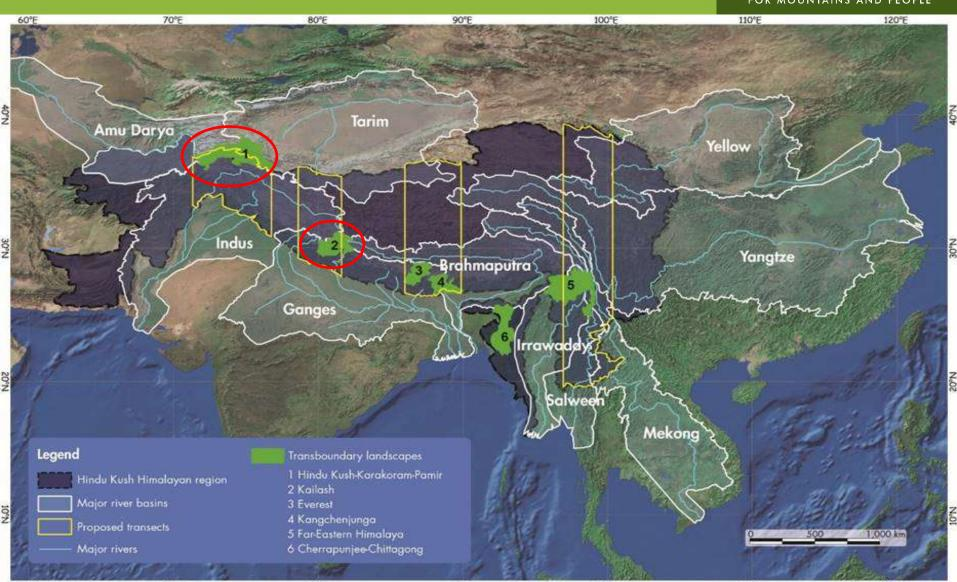




Transboundary Landscapes



FOR MOUNTAINS AND PEOPLE



Kailash Sacred Landscape (KSL)



FOR MOUNTAINS AND PEOPLE




China, India and Nepal with an area of 31000 km².

Numerous sacred sites & 6 PAs

The Kailash-Manasarovar area forms the upper catchment of four of Asia's major rivers.

Mt. Kailash

ICIMOD





Participatory Natural Resource Management



Invasive speciesimpact analysis and management



Long term socioecological monitoring



Springshed research



Climate Proofing Value chains



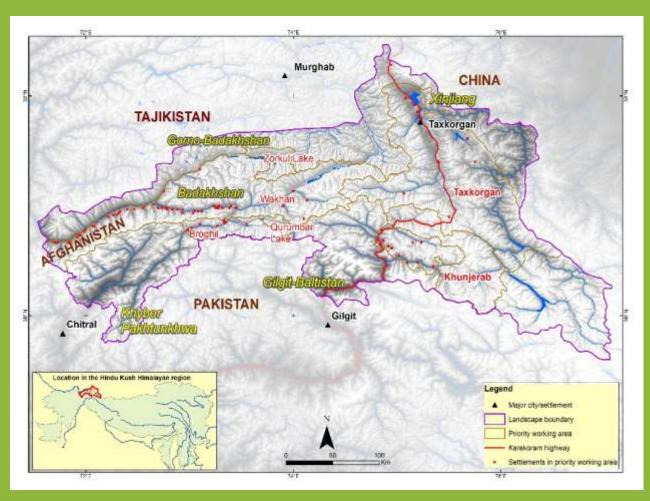
Management planning for ecosystem services



Hindu Kush Karakoram Pamir Landscape (HKPL)



FOR MOUNTAINS AND PEOPLE



Area of 33000 km²

Pastoralism and agro-pastoralism

Wildlife- Marco Polo and Snow Leopard

Key Activities



FOR MOUNTAINS AND PEOPLE

- Rangeland assessment and resource use survey
- Livelihood diversification through value chains
- Supporting the development of Management Plan through a socio-economic study in Broghil National Park, Pakistan
- Regional species database
- Transboundary cooperation- Zero Point festival, exchange visits and regional planning

ICIMOD

Pictures from the landscape



















Picture Credit: Yi Shaoliang and Wu Ning, ICIMOD

Thank you

ICIMOD

